
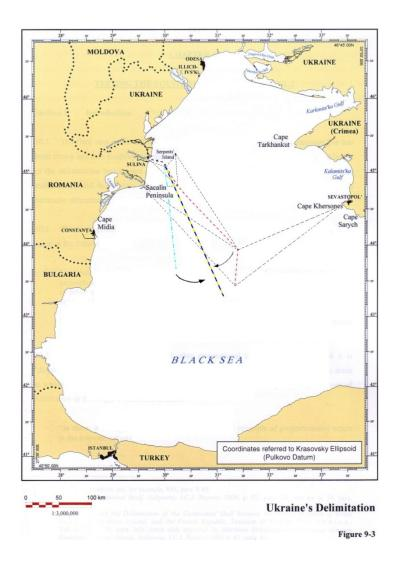


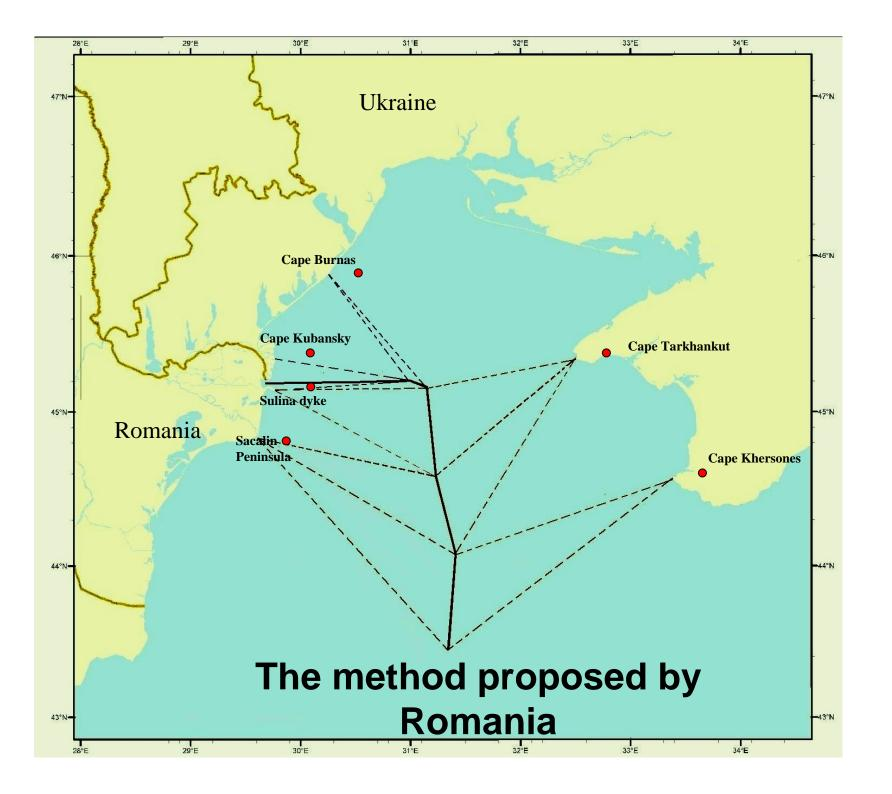
The claims of the Parties



A picture of Serpents' Island

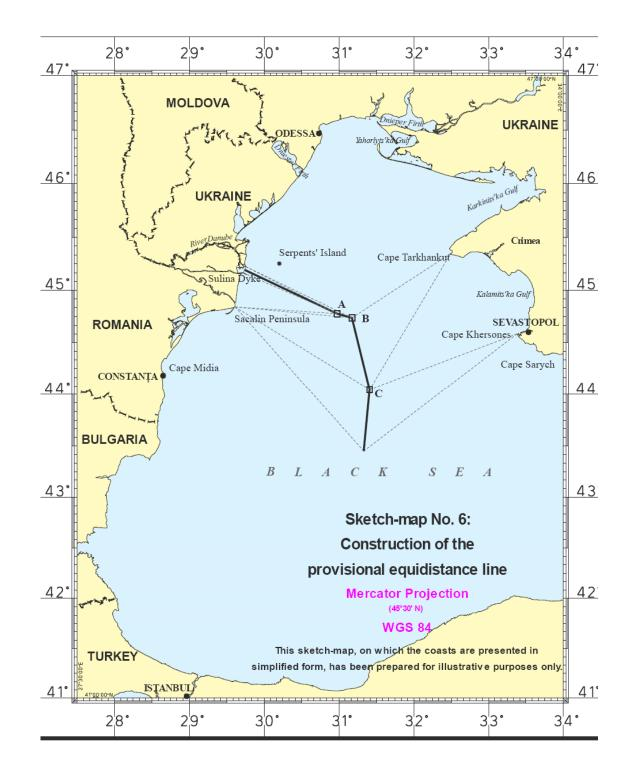


The method proposed by Ukraine



Equidistance line drawn by the Court:

It largely follows the Romanian line; Serpents' Island was completely disregarded

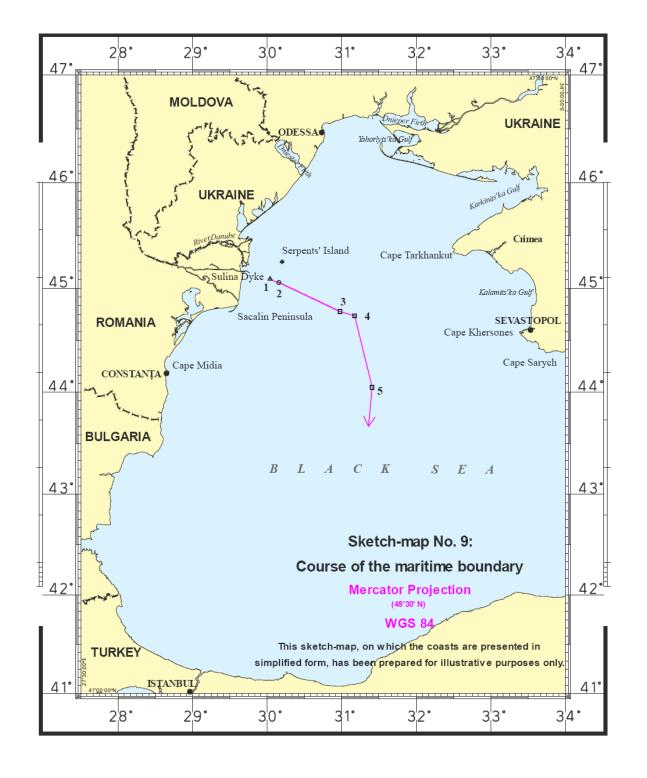


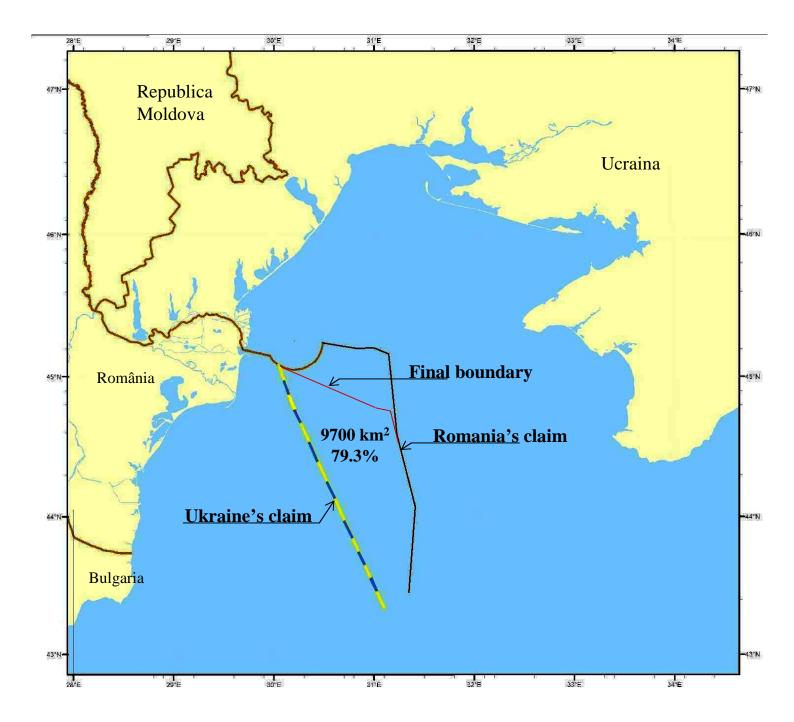


The role of the Ukrainian coast

The Court confirmed that only a part of the Ukrainian coast was relevant for the delimitation with Romania

The final boundary established by the Court





The area allotted to each country by the final boundary